Part		Status
	No Waiting Restrictions	
1.1	At Any Time	Used
1.2	Monday to Sunday 9am- 8pm	not use
1.3	Monday to Sunday 9am to 6pm	Used
1.4	Monday to Saturday 9am to 6pm	Used
1.4	No loading/Unloading	0000
2.1	At Any Time	Used
2.2	Monday to Sunday 8am to 11pm	Used
2.3	Monday to Sunday 8am to 6pm	not use
2.3	Monday to Sunday 8am -9.30am & 11am-6pm	Used
2.5	Monday to Saturday 8am-6pm	not use
2.5	Monday to Saturday 9am- 6pm	Used
2.0	Monday to Saturday 8-9.30am, 12-2pm, 4.30-6pm	Used
2.7	Monday to Saturday 10am- 4pm	Used
	Monday to Saturday 10an-4pm Monday to Saturday 8-9.30 & 4.30-6pm	
2.9		not use
2.10	Monday to Saturday 8am – 9.30 am	Used
2.11	Monday to Saturday 4pm-6pm	not use
2.12	Urban Clearway Monday to Saturday 8am-9.30am and 4pm-6pm	not use
	No Stopping Restrictions	
~ 4	Monday to Friday 8am-9.30am & 2.30-4pm on School Entrance Marking except	
3.1	August.	Used
<u> </u>	Permit Parking	<u> </u>
4.1	Monday to Sunday 9am-8pm	Used
4.2	Monday to Saturday 9am-8pm	not use
4.3	Monday to Sunday 9am-8pm except 9am-4pm on any Saturday	not use
4.4	Zone N and Zone R Only Monday to Sunday 9am to 8pm	not use
4.5	Monday to Saturday 10-11am & 2-3pm	not use
4.6	Monday to Sunday 10-11am & 7-8pm	not use
<u> </u>	Shared Permit or Pay & Display Parking	
5.1	Low Tariff - Short Term - 2 hrs No Return 4 hrs Mon-Sun 9am-8pm	not use
	Low Tariff - Short Term- 2 hrs No Return 4 hrs Mon-Sun 9am-8pm (Zone N & R	
5.2	permits)	not use
5.3	Low Tariff - Short term - 2 hrs No Return 4 hrs Mon-Sat 9am-8pm	not use
5.4	Low Tariff – Medium Term - 4 hrs No Return 4hrs Mon- Sun 9am-8pm	not use
5.5	Low Tariff – Medium Term - 4 hrs No Return 4hrs Mon-Sat 9am-8pm	not use
5.6 5.7	Low Tariff Medium Term (School) 4 hrs No Return 4 hrs Mon-Sat 9am-8pm	not use
5.7 5.8	Low Tariff – Long Term - 11 hrs Mon–Sun 9am-8pm Low Tariff – Long Term - 11 hrs Mon–Sun 9am-8pm	not use
5.9	Low Tariff Long Term (School) 11 hours Mon- Sat 9am-8pm	not use
5.9 5.10	Low Tariff - Long term – 11 hrs - Mon-Sat 9am-8pm	not use
5.10	Low Tariff - Long term - 9 hrs - Mon-Fri 9am-6pm	not use
5.12	Medium Tariff - Short Term - 2hrs No Return 4hrs Mon-Sun 9am-8pm	Used
5.13	Medium Tariff - Short Term-2 hrs No Return 4 hrs Mon- Sat 9am- 8pm	not use
5.14	Medium Tariff Short Term (School) 2hrs No Return 4 hrs Mon-Sat 9am-8pm	not use
5.15	Medium Tariff - Medium Term - 4hrs No Return 4hrs Mon-Sun 9am-8pm	Used
5.16	Medium Tariff - Medium Term - 4hrs No Return 4hrs Mon-Sat 9am-8pm	not use
5.17	Medium Tariff Medium Term (School) 4 hrs No Return 4 hrs Mon-Sat 9am-8pm	not use
5.18	High tariff - Short term - 2hrs No Return 4hrs Mon-Sun 9am- 8pm	Used
5.19	Low Tariff- Medium Term - 4 hrs No Return 24 hrs Mon-Sun 9am-8pm	not use
	Exclusive Pay & Display Parking	101 030
6.1	Low Tariff Short Term P&D 2 hours No Return 4hrs Mon-Sat 9am-6pm	not use
0.1	Low rain chort rentified 2 hours no return this won-oat sam-opin	Used

6.3	Medium Tariff Short Term P&D 2 hours No Return 4 hrs Mon-Sat 9am-6pm	not used
6.4	High Tariff Short Term P&D 2 hours No Return 4hrs Mon-Sun 9am-6pm	Used
6.5	High Tariff Short Term P&D 2 hours No Return 4hrs Mon-Sat 9am-6pm	not used
	Doctors Parking Places	
7.1	At Any Time	not used
7.2	8am-8pm on any day	not used
7.3	Mon-Sat 8am-7pm	not used
7.4	Mon-Fri 8.30am-6pm	not used
	Car Club Parking Places	
8.1	At Any Time (City Car Club)	Used
8.2	At Any Time (Whizzgo)	not used
8.3	At Any Time (Streetcar)	not used
	Disabled Badge Holders Parking Places	
9.1	At Any Time	Used
9.2	Monday to Sunday between 9am and 6pm	Used
	Monday to Saturday between 8am and 6pm Inclusive Maximum Length of Stay 3	not used
9.3	hours no return within 1 hour	
9.4	Mon- Sun For a period of 3 hours (no return within 1 hour)	Used
9.5	Monday to Sunday between 8am and 8pm	not used
0.0	Limited Waiting Parking Places	not used
10.1	Mon-Sun 2 hours No Return in 1 hour 9am- 8pm	not used
10.2	1 hour No Return in 1 hour 8am - 6pm Monday to Saturday	not used
	Motorcycle Parking Places	
11.1	At Any Time	Used
	Loading Bays	•
12.1	At Any Time	Used
12.2	24 hours of any day 30mins no return within 1 hour residential roads	not used
12.3	Mon- Sat 9am- 6pm 30mins no return within 1 hour commercial roads	not used
12.4	Mon- Sun 9am-8pm 1 hour no return within 30 minutes	not used
12.5	Mon-Sat 8am-6pm 30 mins no return within 1 hour	not used
12.6	Mon-Sat 9am-6pm	not used
12.7	Mon-Sat 9am-6pm 30 mins no return within 1 hour	Used
12.8	Mon-Sat 9am-6pm 1 hour no return within 1 hour	not used
12.9	Mon-Sat 8am-6pm 1 hour no return within 1 hour	not used
12.10.	12am to 10am and 4pm to 12am limited to 1 hour	Used
	Taxi Ranks	
13.1	At Any Time	Used
13.2	Taxi Rank and Loading bay	Used
	Ambulance Parking Bays	Used
14.1	At Any Time	Used
	Police Parking Bays	
15.1	At Any Time	Used
	Public Service Vehicles	
16.1	At Any Time	Used
	Buses	not used
17.1	Bus Stand – Waiting limited 20 mins no return within 1 hour	not used
	Streets Eligible for Resident's Permits	

Part 1.1 No Waiting At Any Time

Item No	Street Name	Side of Road	Description	CPZ
1	Bartholomew's	Both	Whole Length	Z
2	Bedford Place	Both	Whole Length	Z
3	Bedford Square	Both	Whole Length	Z
4	Belvedere Terrace	Both	Whole Length	Z
5	Black Lion Street	Both	Whole Length	Z
6	Bond Street	Both	Whole Length	Z
7	Bond Street Row	Both	Whole Length	Z
8	Borough Street	Both	Whole Length	Z
9	Boyce's Street	Both	Whole Length	Z
10	Bread Street	Both	Whole Length	Z
-	Brills Lane			
11		Both	Whole Length	Z
12	Cannon Place	Both	Whole Length	Z
13	Castle Square	Both	Whole Length	Z
14	Castle Street	Both	Whole Length	Z
15	Cavendish Place	Both	Whole Length	Z
16	Church Street	Both	Between Queens Road and Marlborough Place	Z
17	Clarence Square	Both	Whole Length	Z
18	Clifton Place	Both	Whole Length	Z
19	Clifton Terrace	Both	Whole Length	Z
20	Cranbourne Street	Both	Whole Length	Z
21	Crown Street	Both	Whole Length	Z
22	Dean Street	Both	Whole Length	Z
22	Duke Street	Both	Whole Length	Z
23	Dyke Road	Both	Between Church Road and Western Road	Z
25	East Street	Both	Whole Length	Z
26	Farm Yard	Both	Whole Length	Z
27	Gardner Street	Both	Whole Length	Z
28	Grand Parade	Both	Whole Length	Z
29	Grenville Street	Both	Whole Length	Z
30	Hampton Place	Both	Whole Length	Z
31	Hampton Street	Both	Whole Length	Z
32	Jubilee Street	Both	Whole Length	Z
33	King Place	Both	Whole Length	Z
34	Kings Road	Both	Whole Length	Z
35	King Street	Both	Whole Length	Z
36	Little East Street	Both	Whole Length	Z
37	Little Preston Street	Both	Whole Length	Z
38	Marlborough Place	Both	Whole Length	Z
39	Marlborough Street	Both	Whole Length	Z
40	Middle Street	Both	Whole Length	Z
41	Montpelier Place	Both	Whole Length	Z
42	Montpelier Road	Both	Whole Length	Z
43	Montpelier Street	Both	Whole Length	Z
44	Montpelier Terrace	Both	Whole Length	Z
45	Montpelier Villas	Both	Whole Length	Z
-	•		Whole Length - From its junction with Church Street to its	
46	New Road	East	junction with North Street	Z
47	New Road	West	From the junction of Church Street southwards to a point 41.5 metres south.	Z
40	New Deed	\\/+	From a point 68.5 metres south of the southern kerbline of	-
48	New Road	West	Church Street, southwards to the junction with North Street.	Z
49	Norfolk Buildings	Both	Whole Length	Z
50	Norfolk Road	Both	Whole Length	Z
51	Norfolk Square	Both	Whole Length	Z
52	Norfolk Street	Both	Whole Length	Z
53	North Street Quadrant	Both	Whole Length	Z
54	Norfolk Terrace	Both	Whole Length	Z
55	North Place	Both	Whole Length	Z
56	North Street	Both	Whole Length	
57	Old Steine	Both	Whole Length	Z
58	Orange Row	Both	Whole Length	Z
59	Oriental Place	Both	Whole Length	Z
60	Palace Place	Both	Whole Length	Z
61	Pavilion Parade	Both	Whole Length	Z
62	Pavilion Street	Both	Whole Length	Z
63	Pool Valley	Both	Whole Length	Z
64	Portland Street	Both	Whole Length	Z
		Dout	The congri	1 4

Part 1.1 No Waiting At Any Time

Item No	Street Name	Side of Road		CPZ
66	Prince Albert Street	Both	Whole Length	Z
67	Prince's Place	Both	Whole Length	Z
68	Princes Street	Both	Whole Length	Z
69	Queen Square	Both	Whole Length	Z
70	Queens Road	Both	Between North Road and North Street	Z
71	Queensbury Mews	Both	Whole Length	Z
72	Regency Road	Both	Whole Length	Z
73	Regency Road	Both	Whole Length	Z
74	Regency Mews	Both	Whole Length	Z
75	Regency Square	Both	Whole Length	Z
76	Regent Hill	Both	Whole Length	Z
77	Regent Row	Both	Whole Length	Z
78	Regent Street	Both	Whole Length	Z
79	Russell Place	Both	Whole Length	Z
80	Russell Road	Both	Whole Length	Z
81	Russell Square	Both	Whole Length	Z
82	Ship Street	Both	Whole Length	Z
83	Sillwood Road	Both	Whole Length	Z
84	Sillwood Street	Both	Whole Length	Z
85	South Street	Both	Whole Length	Z
86	Spring Gardens	Both	Whole Length	Z
87	Spring Street	Both	Whole Length	Z
88	St. Margaret's Place	Both	Whole Length	Z
89	Stone Street	Both	Whole Length	Z
90	Temple Street	Both	Whole Length	Z
91	Tichbourne Street	Both	Whole Length	Z
92	Upper North Street	Both	Whole Length	Z
93	Victoria Place	Both	Whole Length	Z
94	Victoria Street	Both	Whole Length	Z
95	West Street	Both	Whole Length	Z
96	Western Road	Both	Between Norfolk Road and North Street	Z
97	Western Street	Both	Whole Length	Z
98	Western Terrace	Both	Whole Length	Z
99	Windsor Street	Both	Whole Length	Z

BH134.xls

Part 1.2 No Waiting Monday to Sunday 9am to 8pm Not used

Part 1.3 No Waiting Monday to Sunday 9am-6pm

Item No	Street Name	Side of Road	Description	CPZ	
1	1 Russell Place		from a point 8 metres north of the northern kerbline of Russell Road	7	
I	Russell Flace	West	northwards for a distance of 10.8 metres	2	

Part 1.4 No Waiting Monday to Saturday 9am to 6pm

Item No	Street Name	Side of Road	Description	CPZ
1	Bedford Place	East	From a point 5.5 metres north of the northern kerbline of Sillwood Street, northwards for a distance of 13 metres.	Z
2	Bedford Place	West	from a point 2.7 metres south of the prolongation of the southern kerbline of Norfolk Square southwards for a distance of 10.3 metres.	Z
3	Bedford Square	West	East Limb - From a point opposite 11 metres south of the northern boundary of the Brighton Hotel, southwards for a distance of 4 metres.	Z
4	Cavendish Place	Both	From a point 8 metres south of the southern kerbline of Cavendish Place southwards for 5 metres.	Z
5	Crown Street	West	from the southern property boundary of no.10 Crown Street, southwards for a distance of 14 metres	Z
6	Little Preston Street	West	From a point adjacent to the southern boundary of the Holiday Inn Hotel, northwards for 78 metres.	Z
7	Marlborough Street	West	From a point 3 metres from the northern kerbline of Western Road northwards for a distance of 11 metres.	Z
8	Montpelier Place	South	from a point 6 metres east of the junction with Borough Street, eastwards to a point 6 metres west of the junction with Temple Street	Z
9	Montpelier Place	South	from a point 19 metres east of the junction with Temple Street, eastwards to a point 2 metres west of the junction with Montpelier Road	
10	Montpelier Road	East	From a point 9 metres south of the southern kerbline of Sillwood Street, southwards for a distance of 9.5 metres.	
11	Montpelier Villas	East	from a point 8.3 metres south of the southern kerbline of Victoria Road southwards for a distance of 12.9 metres	
12	Montpelier Villas	East	from a point 30.7 metres south of the southern kerbline of Victoria Road southwards for a distance of 13 metres.	Z
13	Montpelier Villas	East	from a point 53.2 metres south of the southern kerbline of Victoria Road southwards for a distance of 14 metres	
14	Montpelier Villas	East	from a point 6 metres north of the northern kerbline of Montpelier Terrace northwards for a distance of 24.9 metres	
15	Montpelier Villas	East	from a point 44.1 metres north of the northern kerbline of Montpelier Terrace northwards for a distance of 13.7 metres	Z
16	Montpelier Villas	East	from a point 67.5 metres north of the northern kerbline of Montpelier Terrace northwards for a distance of 11.2 metres	Z
17	Norfolk Square	South	From a point 3 metres west of the western property boundary of no 30 Norfolk Square, eastwards for a distance of 38 metres.	Z
18	Preston Street	East	From a point 67 metres from the north east junction of Kings Road, northwards to a point 23 metres north of the northern kerbline of Castle Street.	Z
19	Regency Square	North	from the western property boundary of no. 37 Regency Square, westwards for a distance of 14 metres	Z
20	Spring Street	East	from the southern property boundary of no.28 Spring Street, southwards for a distance of 42 metres	Z
21	Upper North Street	North	from a point 2.2 metres west of the boundary wall between Nos. 87 & 88 eastwards for a distance of 15.1 metres	Z
22	Upper North Street	North	From the property bounday between Nos. 101 and 102 Upper North Street, eastwards for a distance of 12.5 metres.	Z
23	Western Road	North	from a point 6 metres east of the junction with Norfolk Road, eastwards for a distance of 16 metres	Z
24	Western Road	North	from the eastern property boundary of no. 117/118 Western Road, eastwards for a distance of 15 metres	Z
25	Western Road	South	from the eastern property boundary of no. 110 Western Road, westwards for a distance of 22 metres	Z
26	Western Road	South	from a point 3 metres east of the junction with Bedford Place, eastwards for a distance of 33 metres	Z
27	Western Street	West	From a point 2 metres north of the northern kerbline of Norfolk Street, northwards for 11 metres.	Z
28	Western Street	West	From a point 1 metres south of a point opposite the northern kerbline of Sillwood Street, northwards for 6.5 metres.	Z

Part 2.1

No Loading At any Time

tem No	Street Name	Side of Road	Description	CPZ
1	Bond Street	West	Whole length	Z
2	Bond Street	East	From the northern kerbline of North Street, northwards for a distance of 40 metres	Z
3	Bond Street	East	From the southern property boundary of no. 31 Bond Street, northwards to the northern property boundary of no. 28 Bond Street	Z
4	Bond Street	East	From a point 5 metres south of the southern kerbline of Church Street, southwards for a distance of 6 metres	Z
5	Canon Place	West	From the northern kerbline of Kings Road, northwards for 15 metres.	Z
6	Castle Square	Both	Whole length	Z
7	Duke Street	South	From the eastern kerbline of Middle Street, eastwards for a distance of 25 metres	Z
8	Hampton Place	East	From the northern kerbline of Western Road, northwards for a distance of 43 metres	Z
9	Hampton Place	West	From the northern kerbline of Western Road, northwards for a distance of 15 metres	Z
10	Hampton Place	West	From the northern property boundary of no. 3 Hampton Place, southwards for a distance of 17 metres	Z
11	Marlborough Street	West	From a point 18 metres north of the northern kerbline of Western Road, northwards to the southern kerbline of Upper North Street	
12	Montpelier Road	East	From the southern kerbline of Western Road, southwards for a distance of 21 metres	Z
13	Montpelier Road	East	From the southern property boundary of no. 28 Montpelier Road northwards for a distance of 17 metres	Z
14	North Street	North	From it's junction with Dyke Road, eastwards to the western kerbline of Windsor Street.	Z
15	North Street	North	From the western kerbline of King Place eastwards to a point 25.5 metres west of the eastern flank wall of the Chapel Royal.	
16	North Street	North	From a point 20.5 metres west of the eastern flank wall of 173 North Street eastwards to the junction with Castle Square.	
17	North Street	South	From it's junction with Dyke Road eastwards to a point 104 metres east of the eastern kebrline of Ship Street.	Z
18	North Street	South	From the western kerbline of East Street, westwards for a distance of 64 metres.	Z
19	Old Steine	East	From a point 12 metres north of the northenr kerbline of St James Street, northwards for a distance of 18 metres	Z
20	Old Steine	East	From the southern kerbline of St James Street, southwards to the northenr kerbline of Steine Street	Z
21	Pavilion Parade	East	From the southern kerbline of Edward Street, southwards to a point 45 metres south of the southern kerbline of Pavilion Street	Z
22	Preston Street	West	From the southern kerbline of Western Road, southwards for a distance of 22 metres	Z
23	Railway Street	North, West & South	from the eastern property boundary of no.11 Railway Street westwards, southwards then eastwards for a distance of 23.5 metres to cover turning area.	Z
24	Regent Hill	East	From the northern kerbline of Western Road, northwards to a point opposite the southern property boundary of no. 17 Regent Hill	Z
25	Regent Hill	East	From the southern kerbline of Upper North Street, southwards for a distance of 15 metres	Z
26	Regent Hill	West	From the northern kerbline of Western Road, northwards for a distance of 60 metres	Z
27	Regent Hill	West	From the southern kerbline of Upper North Street, southwards for a distance of 20 metres	Z
28	Ship Street	East	From the northern kerbline of Prince Albert Street, northwards for a distance of 46 metres	Z
29	Ship Street	East	From a point 3 metres south of the southern property boundary of no. 44 Ship Street, southwards for a distance of 26 metres	Z
30	Ship Street	Both	From the southern kerbline of North Street, southwards for a distance of 25 metres.	Z
31	St Margarets Place	Both	Whole length	Z

32	Terminus Place	North, West & South	from a point adjacent to 2.5 metres east of the common property boundary of Nos. 8 and 9 Terminus Place, westwards, southwards then eastwards for a distance of 24 metres to cover turning area.	z
33	Terminus Street	North, West & South	side from the eastern property boundary of no.12 Terminus Street westwards, southwards then eastwards for a distance of 21.9 metres to cover turning area.	Z
34	Upper North Street	South	From the western kerbline of Marlborough Street, westwards for a distance of 8 metres	Z
35	Upper North Street	North	From a point 3 metres east of the eastern property boundary of no. 103 Upper North Street, eastwards for a distance of 25 metres	Z
36	Upper North Street	South	From the eastern kerbline of Regent Hill, eastwards for a distance of 12 metres	Z
37	West Street	East	From the northern kerbline og Kings Road, northwards to a point 5 metres south of the southern kerbline of South Street	Z
38	West Street	West	From the southern property boundary of no. 39 West Street, northwards to the southern kerbline of North Street	Z
39	West Street	West	From the northern kerbline of King's Road, northwards for a distance of 35 metres.	Z
40	Western Road	South-East	From the southern kerbline of North Street, south-westwards for a distance of 35.5 metres.	Z

Part 2.2

No Loading 8am to 11pm

Item No	Street Name	Side of Road	Description	CPZ
1	Dyke Road	North-east side	From the tangent point of the southern kerbline of its junction with Church Street, south-eastwards to the western kerbline of Queens Road.	Z
2	Dyke Road	South-west side	From a point 19.5 metres north-west of the northern kerbline of its junction with Western Road, south- eastwards and eastwards to the western kerbline of West Street.	Z
3	Western Road	North side	From the eastern kerbline of its junction with Montpelier Road, eastwards for a distance of 89 metres.	Z
4	Western Road	North side	From a point 25 metres east of the eastern kerbline of its junction with Hampton Place, eastwards for a distance of 18.5 metres.	Z
5	Western Road	North side	From a point 14.5 metres east of the eastern kerbline of its junction with Spring Street, westwards for a distance of 37.5 metres.	Z
6	Western Road	North side	From a point 12 metres east of the eastern kerbline of its junction with Dean Street, westwards for a distance of 28 metres.	Z
7	Western Road	North side	From a point 20.5 metres east of the eastern kerbline of its junction with Crown Street, westwards for a distance of 39 metres.	Z
8	Western Road	North Side	From a point 45.5 metres west of the western kerbline of its junction with Regent Hill, eastwards for a distance of 125 metres.	Z
9	Western Road	North Side	From the western kerbline at its junction with Dyke Road, westwards for a distance of 59 metres.	Z
10	Western Road	South side	From the western kerbline of its junction with Dyke Road, eastwards to a point 57 metres east of the eastern kerbline of its junction with Clarence Square.	Z

Part 2.3 No Loading Monday to Sunday 8am to 6pm

Item No	Street Name	Side of Road	Description	
Not Used				

Part 2.4 No Loading 8am- 9.30am & 11am - 6pm

Item No	Street Name	Side of Road	Description	CPZ
1	Western Road	North side	From a point 89 metres east of the eastern kerbline of its junction with Montpelier Road, eastwards to a point 25 metres east of the eastern kerbline of its junction with Hampton Place.	z
2	Western Road	North side	From a point 75 metres east of the eastern kerbline of its junction with Regent Hill, eastwards for a distance of 31 metres	z
3	Western Road	South side	From the eastern kerbline of its junction with Montpelier Road, eastwards to a point 57 metres east of the eastern kerbline of its junction with Clarence Square.	Z

Part 2.5 No Loading Monday to Saturday 8am-6pm

Item No	Street Name	Side of Road	Description	
Not Used				

Part 2.6	
No Loading Monday to Saturday 9am - 6pi	m

Item No	Street Name	Side of Road	Description	CPZ
1	Boyce's Street	North	Whole length	Z
2	Boyce's Street	South	From the eastern kerbline of West Street, eastwards for a distance of 8 metres	Z
3	Cannon Place	East	From the southern kerbline of Russell Road, southwards for a distance of 15 metres	Z
4	Cannon Place	East	From the northern kerbline of Kings Road, northwards for a distance of 48 metres	Z
5	Cannon Place	West	From a point 15 metres north of the junction with King's Road, northwards for a distance of 18.5 metres.	Z
6	Cannon Place	West	From the southern kerbline of Clarence Square, southwards for a distance of 13 metres	Z
7	Castle Street	Both	From the eastern kerbline of Preston Street, eastwards for a distance of 6 metres	Z
8	Castle Street	East	From the northern property boundary of no. 39 Castle Street, northwards for a distance of 16 metres	Z
9	Castle Street	West	From a point 5 metres north of the northern kerbline of Stone Street, southwards to a point 5 metres south of the southern kerbline of Stone Street	Z
10	Castle Street	East and South	From a point 2 metres south of the southern property boundary of no. 38 Castle Street, southwards and then westwards to a point 10 metres east of the eastern property boundary of no. 30 Castle Street	Z
11	Castle Street	West and North	From the northern property boundary of no. 7 Castle Street, southwards and then westwards to a point 11 metres east of the eastern property boundary of no. 8 Castle Street	Z
12	Clarence Square	South	From opposite a point the rear property boundary of no. 1 Clarence Square, eastwards for a distance of 12 metres	Z
13	Hampton Place	East	From the northern kerbline of Hampton Street, northwards for 3 metres.	Z
14	Hampton Street	Both	From the western kerbline of Spring Street, westwards for a distance of 15 metres	Z
15	Hampton Street	Both	From the eastern kerbline of Hampton Place, eastwards for a distance of 30 metres	Z
16	Preston Street	East	From a point 6 metres north of the northern kerbline of Stone Street, southwards to a point 6 metres south of the southern kerbline of Stone Street	Z
17	Preston Street	East	From a point 6 metres north of the northern kerbline Castle Street, southwards to a point 6 metres south of the southern kerbline of Stone Street	Z
18	Prince Albert Street	North	From the western property boundary of no. 17 Prince Albert Street, eastwards for a distance of 38 metres	Z
19	Regency Road	Both	From the western kerbline of West Street, westwards for a distance of 8 metres	Z
20	Regent Hill	West	From the southern property boundary of no. 21 Regent Hill, northwards for a distance of 16 metres	Z
21	Russell Road	Both	From the western kerbline of West Street, westwards for a distance of 35 metres	Z
22	Russell Road	Both	From the eastern kerbline of Cannon Place, eastwards for a distance of 67 metres	Z
23	South Street	Both	From the eastern kerbline of West Street, eastwards for a distance of 10 metres	Z
24	Stone Street	Both	From the eastern kerbline of Preston Street, eastwards for a distance of 6 metres	Z
25	Stone Street	Both	From the western kerbline of Castle Street, westwards for a distance of 6 metres	Z
26	West Street	East	From the northern kerbline of Boyce's Street, northwards to the southern kerbline of North Street	Z

27	West Street	East	From the southern kerbline of Boyce's Street, southwards for a distance of 15 metres	Z
28	West Street	East	From a point 2 metres north of the southern property boundary of no. 67 West Street, southwards to the southern property boundary of no. 77 West Street	Z
29	West Street	West	From the southern kerbline of Regency Road, southwards to the northern kerbline of Russell Road	Z
30	West Street	West	From the southern kerbline of Russell Road, southwards to the northern property boundary of the Kingswest Boulevard Entertainment Centre	Z
31	West Street	West	From the northenr kerbline of Regency Road, northwards for a distance of 8 metres	Z
32	West Street	West	From the northern property boundary of No. 33 West Street, northwards for a distance of 16 metres	Z
33	West Street	East	From a point 5 metres south of the southern kerbline of South Street, northwards to a point 5 metres north of the northern kerbline of South Street	Z

Part 2.7 No Loading Monday to Saturday 8-9.30am, 12-2pm, 4.30 -6pm

Item No	Street Name	Side of Road	Description	CPZ
1	Queens Road	East	From the southern property boundary of no. 118 Queens Road, southwards to a point 20 metres north of the northern kerbline of North Street	Z
2	Queens Road	West	From the northern kerbline of Church Street, northwards to the southern kerbline of North Road	Z

Part 2.8			
No Loading	Monday to Sat	urday 10a	am - 4pm

Item No	Street Name	Side of Road	Description	CPZ
1	West Street	West	From the northern property boundary of no. 38 West Street, southwards for a distance of 40 metres	Z
2	Market Street	West	From a point 1 metre south of the souhtern property boundary of no. 41 Market Street, northwards for a distance of 14 metres	Z
3	Market Street	East	From a point 2 metres south of the souhtern property boundary of no. 23 Market Street, northwards for a distance of 12 metres	Z
4	Market Street	Northea st	From a point 2 metres north of the southern property boundary of no. 47 Market Street, south eastwards for a distance of 28 metres	Z
5	Brighton Place	East & North	From a point 2 metres south of the southern property boundary of no. 2 Brighton Place, northwards then westwards for a distance of 36 metres	Z
6	Brighton Place	West & South	From the northern property boundary of no. 9 Brighton Place, northwards then westwards for a distance of 31 metres	Z

Part 2.9 No Loading Monday to Saturday 8am- 9.30am and 4.30-6pm

Item No	Street Name	Side of Road	Description	
Not Used				

Part 2.10 No Loading Monday to Saturday 8am - 9.30am

Item No	Street Name	Side of Road	Description	CPZ
1	Queens Road	East	From the southern kerbline of North Road, southwards to the southern property boundary of no. 118 Queens Road	Z
2	Queens Road	West	From the southern kerbline of Church Street, southwards to the southern property boundary of no. 1 Queens Road	Z

Part 2.11 No Loading Monday to Saturday 4pm - 6pm

Item No	Street Name	Side of Road	Description	
Not Used				

Urban Clea	Urban Clearway Monday to Saturday 8am-9.30am and 4pm-6pm						
Item No	Street Name	Side of Road	Description				
Not Used							

Part 2.12 Urban Clearway Monday to Saturday 8am-9.30am and 4pm-6pm

Part 3.1 No Stopping Monday to Friday 8am-9.30am and 2.30-4pm on School Entrance Markings except

Item No	Street Name	Side of Road	Description	CPZ
1	Spring Street		From a point 20 metres south of the southern kerbline of Upper North Street southwards for 25.56 metres.	Z

Part 4.1	
Permit parking only from Monday to Sunday between 9am -8pm inclusive	

Permit parking	only from Monday		ay between 9am -8pm inclusive	
Item No	Street Name	Side of Road	Description	CPZ
1	Bedford Place	east	From a point 4metres north of the southern property boundary of no. 24 Sillwood Street, northwards for a distance of 41metres	Z
2	Bedford Place	east	From a point 1 metre south of the northern property boundary of the New Venture Theatre, southwards for a distance of 22metres	Z
3	Bedford Place	west	From a point 3metres north of the southern property boundary of no. 1 Bedford Place, northwards to a point adjacent to the northern property boundary of no. 10 Bedford Place	Z
4	Bedford Place	west	From a point 3metres north of the southern property boundary of no. 11 Bedford Place, northwards for a distance of 28metres	Z
5	Bedford Square	east	From ap oint opposite 2 metres south of the property boundary between Nos. 28 and 29 Bedford Square, southwards for 67 metres.	Z
6	Bedford Square	north	From a point opposite 1metre west of the western property boundary of no. 24 Bedford Square, westwards for a distance of 12metres	Z
7	Bedford Square	south	From a point 2metres west of the eastern boundary fence of Bedford Square, westwards for a distance of 7metres	Z
8	Bedford Square	west	From a point opposite 1metre south of the property boundary of nos. 7/8 Bedford Square, northwards to a point opposite 1metre south of the property boundary of nos. 13/14 Bedford Square	Z
9	Bedford Square	West	East Limb - From a point opposite 14 metres south of the northern boundary of the Brighton Hotel, southwards for a distance of 7 metres.	Z
10	Borough Street	west	From a point adjacent to the property boundary of nos. 23/24 Borough Street, southwards to a point 2metres south of the property boundary of nos. 3/4 Borough Street	Z
11	Castle Street	north	From a point adjacent to the property boundary of nos. 10/11 Castle Street, westwards for a distance of 11metres	Z
12	Castle Street	north	From a point adjacent to the eastern property boundary of no. 8 Castle Street, eastwards for a distance of 11metres	Z
13	Castle Street	west	From a point adjacent to the southern property boundary of no.61 Castle Street, northwards for a distance of 10metres	Z
14	Cavendish Place	east	From a point 2metres south of the property boundary of nos. 10/11 Cavendish Place, southwards for a distance of 34metres	Z
15	Cavendish Place	east	From a point 17metres south of the southern property boundary of no. 14 Cavendish Place, southwards for a distance of 33metres	Z
16	Cavendish Place	west	From a point adjacent to the property boundary of nos. 6/7 Cavendish Place, southwards for a distance of 52metres	Z
17	Cavendish Place	west	From a point 34metres south of the southern property boundary of no. 3 Cavendish Place, southwards for a distance of 8metres	Z
18	Clarence Square	east	From a point 7 metres north of the northern kerbline of Russell Square, northwards for a distance of 23 metres	Z
19	Clarence Square	east	From a point adjacent to the property boundary of nos. 2/3 Clarence Square, southwards for a distance of 17metres	Z
20	Clarence Square	east	From a point opposite 2metres south of the northern property boundary of no. 20 Clarence Square, southwards for a distance of 17metres	Z

r				
21	Clarence Square	north	From a point opposite 1metre west of the property boundary of nos. 8/9 Clarence Square, eastwards for a distance of 28metres	Z
22	Clarence Square	north	From a point 1metre east of the eastern Property boundary of no. 25 Clarence Square, westwards for a distance of 10metres	Z
23	Clarence Square	north	From a point 3metres west of the eastern property boundary of no.28 Clarence Square, eastwards for a distance of 5metres	Z
24	Clarence Square	west	From a point opposite 2metres north of the property boundary of nos. 4/5 Clarence Square, northwards for a distance of 19metres	Z
25	Clarence Square	west	From a point 1metre south of the northern property boundary of no. 20 Clarence Square, southwards for a distance of 23metres	Z
26	Clifton Place	west	From a point 2 metres north of the southern property boundary of no 68 Upper North Street, northwards for a distance of 15 metres	Z
27	Clifton Place	west	From a point adjacent to the property boundary of nos. 9/10 Clifton Street, northwards for a distance of 47metres	Z
28	Crown Street	east	From a point opposite 1 metre north of the property boundary of nos. 6/7 Crown Street, southwards for a distance of 37metres	Z
29	Crown Street	east	From a point adjacent to property boundary of nos. 16/17 Crown Street, southwards to a point adjacent to the property boundary of nos. 23/24 Crown Street	Z
30	Crown Street	west	From a point adjacent to the property boundary of nos. 14/15 Crown Street, southwards to a point adjacent to the property boundary of nos. 9/10 Crown Street	Z
31	Crown Street	west	From a point 2metres south of the northern property boundary of no. 6 Crown Street, southwards for a distance of 34metres	Z
32	Dean Street	west	From a point adjacent to the property boundary of nos. 21/22 Dean Street, southwards to a point 9metres north of the southern property boundary of no. 162 Western Road	Z
33	Hampton Place	east	From a point 1metres north of the property boundary of nos. 32/34 Hampton Terrace, southwards for a distance of 66metres	Z
34	Hampton Street	north	From a point 11metres west of the western property boundary of no. 8a Hampton Street, westwards for a distance of 6metres	Z
35	Hampton Terrace	north	From a point adjacent to the western property boundary of no. 1 Hampton Terrace, eastwards for a distance of 21metres	Z
36	Marlborough Street	East	From a point 8 metres south of the southern kerbline of Upper North Street sotuhwards to a point 1 metre south of the southern property boundary of No 30.	
37	Middle Street	west	From a point adjacent to the northern property boundary of no. 8 Middle Street, southwards for a distance of 17metres	Z
38	Middle Street	west	From a point adjacent to the northern property boundary of nos. 9 to 12 Middle Street, northwards for a distance of 10metres	Z
39	Montpelier Road	east	From a point 3metres south of the property boundary of nos.70/71 Montpelier Road, southwards to a point 3metres south of the property boundary of nos. 83/84 Montpelier Road	Z
40	Montpelier Road	east	From a point 8.5 metres south of the northern property boundary of No. 85 Montpelier Road, southwards to a point adjacent to the common property boundary between Nos. 87 and 88 Montpelier Road.	Z
41	Montpelier Road	east	From a point opposite 1 metre north of the property boundary of nos. 19/20 Montpelier Street, northwards for a distance of 35metres	Z

ſ	1			
42	Montpelier Road	east	From a point opposite 3metres south of the southern property boundary of no. 1 Montpelier Road, northwards for a distance of 74metres	Z
43	Montpelier Road	west	From a point 4metres north of the property boundary of nos. 53/54 Montpelier Road, southwards to a point 1metre north of the property boundary of nos. 45/46 Montpelier Road	Z
44	Montpelier Road	west	From a point 6metres north of the southern property boundary of no. 10 Montpelier Road, northwards for a distance of 41metres	Z
45	Montpelier Road	West	From a point 42 metres from the north-west junction of Western Road, northwards for a distance of 10 metres.	Z
46	Montpelier Street	east	From a point 1 metre north of the northern property boundary of no. 24 Montpelier Street, southwards to a point 2 metres south of the northern property boundary of no. 32 Montpelier Street	z
47	Montpelier Street	west	From a point adjacent to the property boundary of nos. 21/22 Montpelier Street, southwards for a distance of 49metres	Z
48	Montpelier Street	west	From a point adjacent to the property boundary of nos. 10/11 Montpelier Street, southwards to a point 8metres north of the junction with Montpelier Terrace	Z
49	Montpelier Terrace	north	From a point adjacent to the western property boundary of no. 1 Montpelier Terrace, eastwards to a point adjacent to the property boundary of nos. 6/7 Montpelier Terrace	Z
50	Montpelier Terrace	north	From a point adjacent to the western property boundary of nos. 8/9 Montpelier Terrace, eastwards to a point adjacent to the eastern property boundary of no. 12 Montpelier Terrace	Z
51	Montpelier Villas	west	From a point 3metres north of the property boundary of nos.11/12 Montpelier Villas, southwards for a distance of 10metres	Z
52	Montpelier Villas	west	From a point 6metres north of the property boundary of nos. 13/14 Montpelier Villas, southwards for a distance of 13metres	Z
53	Montpelier Villas	west	From a point 7metres north of the property boundary of nos. 15/16 Montpelier Villas, southwards for a distance of 12metres	Z
54	Montpelier Villas	west	From a point 8metres north of the property boundary of nos. 17/18Montpelier Villas, southwards for a distance of 16metres	Z
55	Montpelier Villas	east	from a point 6 metres south of the junction with Victoria Road, southwards to a point 6 metres north of the junction with Montpelier Terrace	Z
56	Norfolk Road	east	From a point 2metres north of the property boundary of nos. 28/29 Norfolk Road, southwards to a point 3metres south of the property boundary of nos. 44/45 Norfolk Terrace	Z
57	Norfolk Road	west	From a point 4metres north of the property boundary of nos. 17/18 Norfolk Road, southwards for a distance of 70metres	Z
58	Norfolk Road	west	From a point 1metre south of the northern property boundary of no. 3 Norfolk Road, southwards for a distance of 14metres	Z
59	Norfolk Square	north	From a point opposite 3metres west of the western property boundary of no. 30 Norfolk Square, westwards for a distance of 23metres	Z
60	Norfolk Square	north	From a point 2metres east of the western property boundary of no. 35 Norfolk Square, eastwards for a distance of 31metres	Z
61	Norfolk Square	south	From a point 3metres west of the western property boundary of no. 30 Norfolk Square, westwards for a distance of 23metres	Z
62	Norfolk Square	west	From a point adjacent to the northern property boundary of no. 45 Norfolk Square, southwards for a distance of 14metres	Z

63	Norfolk Square	west	From a point adjacent to the northern property boundary of no. 35 Norfolk Square, northwards for a distance of 37metres	Z
64	Norfolk Square	west	From a point adjacent to the northern property boundary of no. 4 Norfolk Square, southwards for a distance of 20metres	Z
65	Norfolk Square	west	From a point 6metres south of the northern property boundary of Norfolk Court, southwards for a distance of 54metres	Z
66	Norfolk Terrace	west	From a point 7 metres north of the southern property boundary of no. 1 Norfolk Terrace, southwards to a point 8metres north of the junction with Montpelier Place	Z
67	Oriental Place	east	From a point adjacent to the property boundary of nos. 17/18 Oriental Place, southwards for a distance of 120metres	Z
68	Oriental Place	west	From a point adjacent to the southern property boundary of no. 28 Oriental Place, southwards for a distance of 15metres	Z
69	Oriental Place	west	From a point adjacent to the property boundary of nos. 34/35 Oriental Place, southwards for a distance of 22metres	Z
70	Portland Street	east	From a point adjacent to the southern property boundary of no. 19 Portland Street, northwards for a distance of 25metres	Z
71	Portland Street	east	From a point 1 metres north of the northern property boundary of no. 10 Portland Street, northwards for a distance of 23 metres	Z
72	Queen Square	east	From a point 5metres north of the southern property boundary of no. 12 Queen Square, northwards for a distance of 5metres	Z
73	Queensbury Mews	east	From a point adjacent to the northern property boundary of No.10 Queensbury Mews, southwards for a distance of 47.5 metres	Z
74	Queensbury Mews	west	From a point 1metre south of the northern property boundary of no. 14 Queensbury Mews, northwards for a distance of 8metres	Z
75	Queensbury Mews	west	From a point 2metres south of the southern property boundary of no.9 Queensbury Mews, southwards for a distance of 14metres	Z
76	Queensbury Mews	west	From a point 4metres north of the southern property boundary of no. 5 Queensbury Mews, southwards for a distance of 10metres	Z
77	Queensbury Mews	west	From a point adjacent to the southern property boundary of no. 1a Queensbury Mews, northwards for a distance of 11metres	Z
78	Regency Square	east	From a point adjacent to the property boundary of nos. 51/52 Regency Square, southwards for a distance of 23metres	Z
79	Regency Square	east	From a point adjacent to the property boundary of nos. 56/57 Regency Square, southwards for a distance of 21metres	Z
80	Regency Square	north	From a point adjacent to the western property boundary of no.43 Regency Square, eastwards for a distance of 23metres	Z
81	Regency Square	north	From a point adjacent to the western property boundary of no.37 Regency Square, eastwards for a distance of 30metres	Z
82	Regency Square	north	From a point 1metre west of the property boundary of nos. 29/30 Regency Square, eastwards for a distance of 32metres	Z
83	Regency Square	south	From a point adjacent to the western property boundary of no.50 Regency Square, eastwards for a distance of 17metres	Z
84	Regency Square	south	From a point opposite the property boundary of nos. 29/30 Regency Square, eastwards for a distance of 28metres	Z

85	Regency Square	south	From a point adjacent to the western property boundary of no. 52 Regency Square, eastwards for a distance of 27metres	Z
86	Regency Square	west	From a point adjacent to the property boundary of nos. 19/20 Regency Square, southwards for a distance of 28metres	Z
87	Regency Square	west	From a point adjacent to the southern property boundary of no. 5 Regency Square, northwards for a distance of 54metres	Z
88	Regency Square	west	From a point 6metres south of the southern property boundary of no. 2 Regency Square, northwards for a distance of 28metres	Z
89	Regency Square	west	From a point opposite the property boundary of nos. 51/52 Regency Square, southwards for a distance of 60metres	Z
90	Regent Hill	east	From a point opposite 4metres north of the property boundary of nos. 14/15 Regent Hill, southwards for a distance of 18metres	Z
91	Regent Hill	west	From a point 1metre north of the property boundary of nos. 14/15 Regent Hill, southwards for a distance of 17metres	Z
92	Russell Square	north	From a point 3metres east of the western property boundary of no. 20 Russell Square, westwards for a distance of 33metres	Z
93	Russell Square	south	From a point 1metre east of the property boundary of nos. 24/25 Russell Square, eastwards for a distance of 57metres	Z
94	Russell Square	west	From a point opposite 2metres south of the northern property boundary of no. 28 Russell Square, southwards for a distance of 11metres	Z
95	Sillwood Road	east	From a point 2metres north of the southern boundary of no. 25 Sillwood Road, northwards to a point 4metres south of the northern property boundary of no. 86 Western Road	Z
96	Sillwood Street	south	From a point 6metres east of the western property boundary of no. 18 Western Road, eastwards for a distance of 6metres	Z
97	Sillwood Street	south	From a point adjacent to the western property boundary of no. 47 Sillwood Street, westwards for a distance of 16metres	Z
98	Sillwood Street	south	From a point 3metres east of the western property boundary of no. 45 Sillwood Street, eastwards for a distance of 20metres	Z
99	Sillwood Street	south	From a point 10 metres from the junction with the western kerbline of Little Preston Street, westwards for a distance of 52 metres.	Z
100	Sillwood Street	south	From a point adjacent to the eastern property boundary of no. 21 Sillwood Street, westwards for a distance of 23metres	Z
101	Spring Street	east	From a point 6metres south of the junction with Upper North Street, southwards to a point opposite the common boundary of property numbers 28/29 Spring Street.	Z
102	Temple Street	West	From a point 10 metres south of the southern kerbline of Montpelier Place southwards to a point 2 metres south of the northern property boundary of No. 1 Temple Street.	Z
103	Temple Street	west	From a point 3metres north of the northern property boundary of no. 25 Temple Street, southwards for a distance of 6metres	Z
104	Temple Street	west	From a point 13 metres north of the northern kerbline of Western Road, northwards to a point 3metres north of the property boundary of nos. 22/23 Temple Street	Z
105	Tichborne Street	east	From a point 1 metre north from the property boundary of nos. 1/2 Tichborne Street, southwards to a point 2 metres south of the property boundary of nos. 7/8 Tichborne Street	Z

Upper North Street	north	From a point 3metres east of the property boundary of no. 70/71 Upper North Street, eastwards for a distance of 24metres	Z
Upper North Street	north	From a point adjacent to the property boundary of nos. 79/80 Upper North Street, eastwards for a distance of 11metres	Z
Upper North Street	north	From a point adjacent to the property boundary of Nos. 83 and 84 Upper North Street, eastwards to a point adjacent to the property boundary of Nos. 101 and 102 Upper North Street.	Z
Victoria Place	north	From a point 4metres east of the western property boundary of no. 32 Montpelier Street, eastwards for a distance of 7metres	Z
Victoria Place	north	From a point 1metre east of the western property boundary of no. 2 Victoria Place, eastwards for a distance of 22metres.	Z
Victoria Road	east	From a point 2metres south of the northern property boundary of no.23 Victoria Road, southwards for a distance of 55metres	Z
Victoria Road	east	From a point 1metre south of the property boundary of nos. 34/35 Victoria Road, southwards for a distance of 31metres	Z
Western Street	east	From a point adjacent to the property boundary of nos. 18/19 Western Street, southwards for a distance of 55metres	Z
Western Street	west	From a point adjacent to the southern property frontage of no.15 Western Street, northwards for a distance of 8metres	Z
Western Street	west	From a point adjacent to the southern property boundary of Embassy Court, northwards for a distance of 41metres	Z
Western Terrace	east	From a point 1metre south of the eastern property boundary of no. 42 Sillwood Road, northwards for a distance of 28metres	Z
	Street Upper North Street Upper North Street Victoria Place Victoria Place Victoria Road Victoria Road Western Street Western Street	StreetnorthUpper North StreetnorthUpper North StreetnorthVictoria PlacenorthVictoria PlacenorthVictoria RoadeastVictoria RoadeastWestern StreeteastWestern StreetwestWestern Streetwest	Opper North Streetnorth70/71 Upper North Street, eastwards for a distance of 24metresUpper North StreetnorthFrom a point adjacent to the property boundary of nos. 79/80 Upper North Street, eastwards for a distance of 11metresUpper North StreetnorthFrom a point adjacent to the property boundary of Nos. 83 and 84 Upper North Street, eastwards to a point adjacent to the property boundary of Nos. 101 and 102 Upper North Street.Victoria PlacenorthFrom a point 4metres east of the western property boundary of no. 32 Montpelier Street, eastwards for a distance of 7metresVictoria PlacenorthFrom a point 1metre east of the western property boundary of no. 2 Victoria Place, eastwards for a distance of 22metres.Victoria RoadeastFrom a point 2metres south of the northern property boundary of no.23 Victoria Road, southwards for a distance of 55metresVictoria RoadeastFrom a point adjacent to the property boundary of nos. 34/35 Victoria Road, southwards for a distance of 31metresWestern StreeteastFrom a point adjacent to the property boundary of no. 18/19 Western Street, southwards for a distance of 35metresWestern StreetwestFrom a point adjacent to the southern property frontage of no.15 Western Street, northwards for a distance of 8metresWestern StreetwestFrom a point adjacent to the southern property boundary of Embassy Court, northwards for a distance of 8metresWestern TerraceeastFrom a point adjacent to the southern property boundary of embassy Court, northwards for a distance of 41metres

Part 4.2

Permit parking only from Monday to Saturday between 9am and 8pm inclusive

	Street Name	Side of Road	Description	
Not used				

Part 4.3 Permit Parking only from Monday to Sunday between 9am-8pm except 9am-4pm on any Saturday

Item No	Street Name	Side of Road	Description	
Not Used				

Part 4.4 Permit parking only from Zone N and Zone R Only from Monday to

Item No	Street Name	Side of Road	Description	
Not Used				

Part 4.5 Permit Parking only from Monday to Saturday between 10-11am and 2-3pm

Item No	Street Name	Side of Road	Description	
Not Used				

Part 4.6 Permit Parking only from Monday to Sunday between 10-11am and 7-8pm inclusive

Item No	Street Name	Side of Road	Description	
Not Used				

Part 5.1

Shared Permit Holders and Low Tariff Short Term Pay & Display parking (for a period of up to 2 hours, no return within 4 hours) from Monday to Sunday between 9am to 8pm inclusive

Item No	Street Name	Side of Road	Description	
Not Used				

Part 5.2

Shared Permit Holders and Low Tariff Short Term Pay & Display parking (for a period of up to 2 hours, no return within 4 hours) from Monday to Sunday between 9am -8pm (Zone R&N)

Item No	Street Name	Side of Road	Description
Not Used			

Shared Permit Holders and Low Tariff Short Term Pay & Display parking (for a period of up to 2 hours, no return wihtin 4 hours) from Monday to Saturday between 9am and 8pm inclusive

Item No	Street Name	Side of Road	Description	
Not used				

Shared Permit Holders and Low Tariff Medium Term Pay & Display parking (for a period of up to 4 hours, no return within 4 hours) from Monday to Sunday between 9am -8pm inclusive

Item No	Street Name	Side of Road	Description
Not Used			



Shared Permit holders and Low Tariff Medium Term (School) Pay & Display parking (for a period of up to 4 hours, no return within 4 hours) from Monday to Saturday between 9am-8pm inclusive

Itom No	Street Name	Side of Road	Description
Not Used			



Shared Permit Holders and Low Tariff Long Term Pay & Display parking (for a period of up to 11 hours) from Monday to Sunday between 9am-8pm inclusive

Item No	Street Name	Side of Road	Description	
Not Used				

Shared Permit Holders and Low Tariff Long Term (School) Pay & Display parking (For a period of up to 11 hours) from Monday to Sundaybetween 9am to 8pm inclusive

Item No	Street Name	Side of Road	Description
Not Used			




Shared Permit Holders and Low Tariff Long Term (School) Pay & Display parking (for a period of up to 11 hours) from Monday to Saturday between 9am to 8pm inclusive

Item No	Street Name	Side of Road	Description
Not Used			

Shared Permit Holders and Low Tariff Long Term Pay & Display parking (for a period up to 11 hours) from Monday to Saturday between 9am and 8pm inclusive

Item No	Street Name	Side of Road	Description
Not used			



Shared Permit Holders and Low Tariff Long Term Pay & Display parking (for a period of up to 9 hours) from Monday to Friday between 9am to 6pm inclusive

Item No	Street Name	Side of Road	Description
Not Used			



Shared Permit Holders and Medium Tariff Short Term Pay & Display parking (for a period of up to 2 hours, no return within 4 hours) from Monday to Sunday between 9am to 8pm inclusive

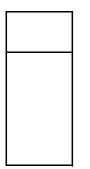
Item No	Street Name	Side of Road	Description	CPZ
1	Bedford Place	west	From a point 2metres north of the property boundary of nos. 14/15 Bedford Place, northwards for a distance of 38metres	Z
2	Borough Street	west	From a point adjacent to the property boundary of nos. 23/24 Borough Street, northwards for a distance of 20metres	Z
3	Montpelier Place	north	From a point 6metres west of the property boundary of nos. 22/23 Montpelier Place, westwards for a distance of 34 metres	Z
4	Montpelier Place	north	From a point 2 metres west of the eastern property boundary of no.19 Montpelier Place, westwards for a distance of 31 metres.	Z
5	Montpelier Road	east	From a point opposite 2metres south of the property boundary of nos. 18/19 Montpelier Road, southwards for a distance of 33metres	Z
6	Montpelier Road	west	From a point adjacent to the southern property boundary of no. 28 Montpelier Road, southwards for a distance of 57metres	Z
7	Norfolk Road	west	From a point adjacent to the property boundary of nos. 25/26 Norfolk Street, southwards for a distance of 49metres	Z
8	Norfolk Square	east	From a point adjacent to the property boundary of nos. 35/36 Norfolk Square, northwards for a distance of 62metres	Z
9	Oriental Place	west	From a point adjacent to the property y boundary of nos. 19/20 Oriental Place, southwards for a distance of 43metres	Z
10	Victoria Street	east	From a point 2metres north of the property boundary of nos. 41/42 Victoria Road, southwards for a distance of 28metres	Z
11	Western Street	east	From a point adjacent to the property boundary of nos. 31/32 western Street, southwards for a distance of 40metres	Z
12	Western Street	west	From a point adjacent to the property boundary of nos. 8/9 western Street, northwards for a distance of 26metres	Z

Shared Permit Holders and Medium Tariff Short Term Pay & Display parking (for a period of up to 2 hours, no return wihtin 4 hours) from Monday to Saturday between 9am and 8pm inclusive

-	-		L
Not used			

Shared Permit Holders and Medium Tariff Short Term (School) Pay & Display parking (for a period of up to 2 hours, no return within 4 hours) from Monday to Saturday between 9am to 8pm inclusive

Item No	Street Name	Side of Road	Description
Not Used			



Shared Permit Holders and Medium Tariff Medium Term Pay & Display parking (for a period of up to 4 hours, no return within 4 hours) from Monday to Sunday between 9am to 8pm

Item No	Street Name	Side of Road	Description	CPZ
1	Bedford Square	east	From a point 1metre south of the property boundary of nos. 7/8 Bedford Square, southwards for a distance of 39 metres	Z
2	Clifton Place	east	From a point adjacent to the property boundary of nos. 9/10 Clifton Place, southwards for a distance of 32metres	Z
3	Montpelier Street	west	From a point adjacent to the property boundary of nos. 33/34 Montpelier Street, southwards to a point metres north of the southern property boundary of no. 42 Montpelier Street	Z
4	Montpelier Street	west	From a point 6 metres south of the southern property boundary of no. 42 Montpelier Street, southwards for a distance of 16.5 metres	Z
5	Montpelier Villas	West	From a point 6metres north of the southern property boundary of no. 20 Montpelier Villas, northwards for a distance of 14metres	Z
6	Montpelier Villas	West	From a point 4 metres north of the southern property boundary of no. 7 Montpelier Terrace, northwards for a distance of 26 metres	Z
7	Norfolk Terrace	east	From a point opposite the property boundary of nos. 8/9 Norfolk Terrace, southwards to a point 4metres north of the southern property boundary of no. 21 Norfolk Terrace	Z
8	Norfolk Terrace	east	From a point opposite 5metres south of the property boundary of nos. 7/8 Norfolk Terrace, northwards for a distance of 56metres	Z

Shared Permit Holders and Medium Tariff Medium Term Pay & Display parking (for a period of up to 4 hours, no return within 4 hours) from Monday to Saturday between 9am and 8pm inclusive

Item No	Street Name	Side of Road	Description	
Not used				

Shared Permit Holders and Medium Tariff Medium Term (School) Pay & Display parking (for a period of up to 4 hours, no return within 4 hours) from Monday to Saturday between 9am to 8pm inclusive

Item No	Street Name	Side of Road	Description	
Not Used				

Shared Permit Holders and High Tariff Short Term Pay & Display parking (for a period of up to 2 hours no return within 4 hours) from Monday to Sunday between 9am to 8pm inclusive

Item No	Street Name	Side of Road	Description	CPZ
1	Bartholomews	east	From a point 3metres north of the southern property boundary of no.8 Bartholomews, northwards for a distance of 37metres	Z
2	Black Lion Street	east	From a point 15metres south of the southern property boundary of Moore House, northwards for a distance of 28metres	Z
3	Cannon Place	west	From a point 6 metres north of the northern kerbline of Russell Square, northwards for a distance of 23 metres	Z
4	Cannon Place	east	From a point 44 metres north of the southern property boundary of no11 Russell Square, northwards for a distance of 13metres	Z
5	Castle Street	north	From a point adjacent to the eastern property boundary of no. 61 Preston Street, westwards for a distance of 11metres	z
6	Castle Street	north	From a point 0.5metres east of the eastern property boundary of no. 19a Castle Street, eastwards for a distance of 7metres	Z
7	Castle Street	north	From a point 2metres east of the eastern property boundary of no. 17 Castle Street, eastwards for a distance of	Z
8	Middle Street	west	From a point 2metres south of the southern kerb line of South Street, southwards for a distance of 23 metres	Z
9	Middle Street	west	From a point 1metre south of the northern property boundary of no. 5 Middle Street, southwards for a distance of 10metres	Z
10	Regency Square	east	From a point 4metres south of the property boundary of no. 14/15 Regency Square, southwards for a distance of 88metres	Z
11	Regency Square	east	From a point 7metres south of the southern property boundary of no. 58 Regency Square, southwards for a distance of 39metres	Z
12	Regency Square	east	From a point 6metres south of the southern kerb line of Queensbury Mews, southwards for a distance of 19metres	Z
13	Regency Square	west	From a point 11metres south of the southern property boundary of no. 58 Regency Square, southwards for a distance of 54metres	Z
14	Russell Square	north	Northern limb - From a point 3 metres west of the property boundary of Nos. 26/27 eastwards for a distance of 32 metres.	Z
15	Spring Gardens	east	From a point 32metres south of the southern kerb line of North Road, southwards for a distance of 10metres (4.5 metres wide at an angle of 90 degrees to the kerb)	Z
16	Spring Gardens	east	From a point 51metres south of the southern kerbline of North Road, southwards for a distance of 15metres (4.5 metres wide at an angle of 90 degrees to the kerb)	Z
17	Spring Street	west	From a point 6metres south of the northern property boundary of no. 55 Upper North Street, southwards for a distance of 23metres	Z
	Spring Street	west	From a point adjacent to the northern property boundary of no. 4 Spring Street, southwards for a distance of 25 metres	Z
18	Stone Street	north	From a point adjacent to the southern property boundary of no. 74 Western Road, eastwards for a distance of 33metres	Z
19	Tichborne Street	west	From a point opposite the southern property boundary of no. 20 Tichborne Street, northwards for a distance of 18metres	Z
20	Tichborne Street	west	From a point opposite 5metres south of the southern property boundary of no.18 Tichborne Street, northwards for a distance of 26metres	Z

Shared Permit Holders and Low Tariff Medium Term Pay & Display parking (for a period of up to 4 hours, no return within 24 hours) from Monday to Sunday between 9am -8pm inclusive

Item No	Street Name	Side of Road	Description	
not used				

Part 6.1

Exclusive Low Tariff Short Term Pay & Display parking (for a period of up to 2 hours no return within 4 hours) from Monday to Saturday between 9am and 6pm inclusive

Item No	Street Name	Side of Road	Description
Not used			



Part 6.2

Exclusive Meduim Tariff Short Term Pay & Display parking (for a period of up to 2 hours no return within 4 hours) from Monday to Sunday between 9am and 6pm inclusive

Item No	Street Name	Side of Road	Description	CPZ
1	Bedford Place	east	From a point 1metre north of the southern property boundary of no. 21a Bedford Place, northwards for a distance of 29metres	Z
2	Borough Street	west	From a point adjacent to the northern property boundary of no. 47 Western Road northwards for a distance of 10metres	Z
3	Borough Street	west	From a point 1metre north of the southern property boundary of no. 1a Borough Street northwards for a distance of 17metres	Z
4	Norfolk Road	east	From a point 2metres south of the property boundary of nos. 48/49 Norfolk Street, northwards for a distance of 24metres	Z
5	Norfolk Square	east	From a point adjacent to the northern property boundary of no. 1 Norfolk Square, southwards for a distance of 18metres	Z
6	Norfolk Square	west	From a point opposite 3metre south of the northern property boundary of no. 1 Norfolk Square, southwards for a distance of 42metres	Z
7	Temple Street	east	From a point 1metre north of the southern property boundary of no. 41 Temple Street, southwards for a distance of 36 metres	Z

Part 6.3 Exclusive Medium Tariff Short Term Pay & Display parking (for a period of up to 2 hours no return within 4 hours) from Monday to Saturday between 9am and 6pm inclusive

Item No	Street Name	Side of Road	Description	
1				

Part 6.4

Exclusive High Tariff Short Term Pay & Display parking (for a period of up to 2 hours no return within 4 hours) from Monday to Sunday between 9am and 6pm inclusive

Item No	Street Name	Side of Road	Description	CPZ
1	Bartholomews	north	From a point adjacent to the western property boundary of no. 24 Market Street, eastwards to a point 1metre east of the eastern property boundary of no. 6 Bartholomews	z
2	Bartholomews	west	From a point adjacent to the northern property boundary of the Town Hall, southwards for a distance of 11.5 metres.	z
3	Church Street	north	From a point opposite 3metres west of the property boundary of nos. 34/36 Church Street, westwards for a distance of 8metres	z
4	Church Street	north	From a point opposite 6metres east of the property boundary of nos. 34/36 Church Street, eastwards for a distance of 16metres	z
5	Duke Street	south	From a point 3metres west of the property boundary of nos. 2/3 Duke Street, eastwards for a distance of 25metres	z
6	East Street	west	From a point 7metres north of the northern property boundary of no. 15 East Street, southwards for a distance of 55metres	z
7	East Street	west	From a point 2metres south of the southern property boundary of no. 1a East Street, southwards for a distance of 14metres	z
8	King Place	west	From a point 19 metres north of the southern property boundary of Nos 139 to 142 North Street, northwards for a distance of 22 metres.	z
9	King Place	north	From a point 20 metres east of the eastern kerbline of King Place (north-south section), eastwards of a distance of 22 metres	z
10	King's Road	south	From a point adjacent to the western property boundary of no. 5 King's Road westwards for a distance of 26metres	z
11	Middle Street	east	From a point 4metres north of the southern property boundary of no. 15 to 17 Middle Street, northwards for a distance of 13metres	z
12	Middle Street	east	From a point 3metres south of the southern property boundary of no. 20 Middle Street, northwards for a distance of 10metres	z
13	Middle Street	east	From a point opposite the southern property boundary of no. 47 Middle Street, northwards for a distance of 17metres	z
14	Old Steine	east	From a point 1metre south of the northern property boundary of no. 19 Old Steine, southwards for a distance of 16metres	z
15	Old Steine	east	From the northern property boundary of no. 53 Old Steine, southwards for a distance of 23 metres (4.5 metres wide at an angle of 90 degrees to the kerbline)	z
16	Old Steine	north	From a point opposite a point 4 metres west of the eastern property boundary of no. 47 Old Steine, eastwards for a distance of 12 metres (4.5 metres wide at an angle of 90 degrees to the kerbline)	z
17	Old Steine	south	From a point 5.2 metres east of the eastern kerbline of Pool Valley, eastwards for a distance of 11.8 metres	Z
18	Pool Valley	northeas t	From a point 9 metres south east of the junction with Old Steine, south eastwards for a distance of 25 metres (4.5 metres at an agle of 90 degrees to the kerbline)	z
19	Pool Valley	west	From a point 1 metre north of the northern property boundary of no. 39, southwards for a distance of 16 metres (4.5 metres wide at an angle of 90 degrees to the kerbline)	z

20	Palace Place	northwe st	From a point opposite 17metres southwest of the north eastern property boundary of no. 3 Palace Place, south westwards for a distance of 17metres	Z
21	Palace Place	northwe st	From a point opposite 3metres southwest of the north eastern property boundary of no. 3 Palace Place, south westwards for a distance of 14metres (4.5 metres wide at an angle of 90 degrees to the kerb)	Z
22	Prince Albert Street	north east	From a point opposite the southern property boundary of no. 59 Ship Street, northwards for a distance of 21metres	Z
23	Prince Albert Street	north east	From a point 3metres northwest of the property boundary of nos. 15b/15c Prince Albert Street, south eastwards for a distance of 15metres	Z
24	Prince Albert Street	north	From a point 2metres east of the property boundary of nos. 21/21a Prince Albert Street, eastwards for a distance of 21metres	Z
25	Ship Street	west	From a point 2metres north of the southern property boundary of Trinity Church, northwards for a distance of 20metres	Z
26	Spring Gardens	west	From a point 15metres north of the northern kerb line of Church Street, northwards for a distance of 38metres (4.5 metres wide at an angle of 90 degrees to the kerb)	Z
27	Windsor Street	east	From a point 2metres north of the southern property boundary of no. 43 Windsor Street, northwards for a distance of 18metres	Z
28	Windsor Street	east	From a point 25 metres north of the northern kerbline of North Street, northwards for a distance of 13metres	Z

Part 6.5

Exclusive High Tariff Short Term Pay & Display parking (for a period of up to 2 hours no return within 4 hours) from Monday to Saturday between 9am and 6pm inclusive


Item No	Street Name	Side of Road	Description
Not used			



Part 7.2

Doctors Parking 8am - 8pm on any day

Item No	Street Name	Side of Road	Description
Not used			



Part 7.3 Doctors Parking Monday to Saturday 8am to 7pm

Litem No	Street Name	Side of Road	Description	
Not Used				

Part 7.4 Doctors Parking Monday to Friday 8.30am to 6pm

Item No	Street Name	Side of Road	Description	
Not Used				

Part 8.1 City Car Club only At Any Time

Item No	Street Name	Side of Road	Description	Permit No.	CPZ
1	Bartholomews	West	From a point 11.5 metres south of the northern property boundary of the Town Hall, southwards for a distance of 7metres.	1-029 & 1-030	Z
2	Bartholomews	West	From a point 18.5 metres southof the northern property boundary of the Town Hall southwards for 3.5 metres (Echelon bay at 90 degree andle to kerb)	1-031	Z
3	Bedford Place	East	From a point 12.8 metres south of the southern kerbline of Western Road southwards for a distance of 5.5 metres.	1-042	Z

Part 8.2 Whizzgo Car Club only At Any Time

Item No	Street Name	Side of Road	Description	
Not used				

Part 8.3 Streetcar Car Club only At Any Time

Item No	Street Name	Side of Road	Description	
Not used				

Part 9.1 Disabled Badge Holders Parking At Any Time

	ed Badge Holders Parking At Any Time				
ltem No	Street Name	Side of Road	Description	CPZ	
1	Bartholomews	west	From a point opposite the property boundary of Nos. 6 and 7 Bartholomews, northwards for a distance of 4.5 metres.	Z	
2	Brills Lane	east	From a point 7metres north of the northern kerb line of Grand Junction Road, northwards for a distance of 19.8metres	Z	
3	Cannon Place	east	From a point opposite 2metres north of the southern property boundary of no11 Russell Square, northwards for a distance of 42metres	Z	
4	Cannon Place	west	From a point 42 metres north of the northern kerbline of Russell Square, northwards for a distance of 13.2 metres	Z	
5	Church Street	north	From a point 19metres east of the property boundary of nos. 118/119 Church Street, eastwards for a distance of 15metres	Z	
6	Crown Street	west	Outside no. 12 Crown Street	Z	
7	Dean Street	west	Outside no. 26 Dean Street	Z	
8	Duke Street	north	From a point 8 metres west of the eastern boundary of Trinity Church, westwards for a distance of 12 metres.	Z	
9	Gardner Street	east	From a point 2metres north of the property boundary of nos. 38/39 Gardner Street, southwards for a distance of 6.6metres	Z	
10	King Place (north - south section)	South-East	From a point 8 metres north of the junction with North Street, northwards for a distance of 24 metres.	Z	
11	King Place (east - west section)	North-West	From a point 50 metres east of the south-eastern kerbline of King Place, eastwards for a distance of 6.6 metres.	Z	
12	Middle Street	west	From a point 6 metres north of the northern kerbline of Kings Road, northwards for a distance of 6.6 metres	Z	
13	Middle Street	west	from a point 78.3 metres north of the northern kerbline of South Street northwards for a distance of 5.5 metres	Z	
14	Middle Street	west	from a point 99 metres north of the northern kerbline of South Street northwards for a distance of 5.5 metres	Z	
15	Montpelier Road	east	From a point 2 metres south of the northern property boundary of No. 85 Montpelier Road, southwards for a distance of 6.5 metres.	Z	
16	Montpelier Road	east	From a point 3metres south of the property boundary of nos. 30/328 Montpelier Road, northwards for a distance of 13.2metres	Z	
17	New Road	west	From a point 41.5 metres south of the southern kerbline of Church Street southwards for a distance of 27 metres.	Z	
18	Norfolk Road	west	outside no. 26 Norfolk Road	Z	
19	Palace Place	west	From a point opposite 22.5 metres southwest of the north-eastern property boundary of no.3 Palace Place, south-westwards for a distance of 11.5 metres.	Z	
20	Prince Albert Street	north-east	from a point 55 metres south east of the eastern kerbline of Ship Street south eastwards for a distance of 5.5 metres	Z	
21	Queen Square	east	From a point adjacent to the southern property boundary of no. 12 Queen Square, northwards for a distance of 5metres	Z	
22	Ship Street	east	From a point 2metres north of the southern property boundary of no.55 Ship Street, northwards for a distance of 13.2metres	Z	
23	Ship Street	west	From a point 4metres north of the northern property boundary of no.2 Ship Street, northwards for a distance of 6.6metres		
24	West Street	east	From a point 2metres north of the southern property boundary of no. 67 West Street, northwards for a distance of 13.2metres	Z	
25	West Street	west	From a point 2metres south of the southern property boundary of no. 34 West Street, southwards for a distance of 26.4metres	Z	
			From a point 2metres south of the property boundary of nos. 6/7 Western		

Part 9.2				
Disabled	Badge Holders Parking	g Monday	to Sunda	y 9am to 6pm

	Street Name	Side of Road	Description	CPZ
1	Castle Street	east	from a point 8 metres south of the northern property boundary of no.61 Western Road southwards for a distance 13.2 metres	Z
2	Castle Street	north	from a point adjacent to the property boundary of nos. 10/11 Castle Street, eastwards for a distance of 6.6 metres	Z
3	Clarence Square (northern carriageway)	north	from a point 23.5 metres east of the prolongation of the western kerbline of the western arm of Clarence Square eastwards for a distance of 16 metres	Z
4	Clarence Square	north	from a point adjacent to the eastern property boundary of No.40 Clarence Square, westwards for a distance of 6.6 metres	Z
5	Hampton Place	west	from a point 5 metres south of the southern property boundary of no.1 Hampton Place, northwards for a distance of 13.2 metres	Z
6	Hampton Street	north	from a point 14 metres east of the eastern property boundary of no.1 Hampton Street, eastwards for a distance of 6.6 metres	Z
7	Marlborough Street	east	from a point 14 metres south of the southern property boundary of no.30 Marlborough Street southwards for a distance of 21 metres	Z
8	Preston Street	east	from a point 1 metres south of the northern property boundary of no.53 Preston Street southwards for a distance of 14 metres	Z
9	Regency Square	north	outside No.30 Regency Square	Z
10	Regency Square	south	from a point adjacent to the western property boundary of No.51 Regency Square westwards for a distance of 3 metres	Z
11	Sillwood Road	east	from a point 2 metres north of the northern property boundary of No.3 Sillwood Road northwards for a distance of 13.2 metres	Z
12	Spring Street	east	from a point 3 metres north of the southern property boundary of No.156 Western Road northwards for a distance of 6.6 metres	Z
13	Spring Street	west	from a point 3 metres north of the southern property boundary of No.155 Western Road northwards for a distance of 6.6 metres	Z

Part 9.3 Disabled Badge Holders Parking Places 8.00am to 6.00pm Monday to Saturday (inclusive) Maximum Length of Stay 3 hours no return within 1 hour

Item No	Street Name	Side of Road	Description
Not Used			



Part 9.4 Disabled Badge Holders Parking Places Maximum Length of Stay 3 hours no return within 1 hour

Item No	Street Name	Side of Road	Description	CPZ
1	Jubilee Street	East	From a point 23 metres north of the northern kerbline of Church Street and for a length of 43 metres.	Z

Part 9.5 Disabled Badge Holders Monday to Sunday between 8am and 8pm

ltem No	Street Name	Side of Road	Description	
Not Used				

Part 10.1

Free Limited Waiting Parking (for a period of up to 2 hours, no return within 1 hour) from Monday to Sunday 9am to 8pm

Item No	Street Name	Side of Road	Description
Not			
Used			

Part 10.2

Free Limited Waiting Parking for One Hour No Return Within One Hour betwee hours of 8.00am and 6.00pm Monday to Saturdays Inclusive

Item No	Street Name	Side of Road	Description
Not Used			

en the



Part 11.1 Motorcycles only At Any Time

viotorcy	cles only At Any			
ltem No	Street Name	Side of Road	Description	CPZ
1	Old Steine	east	From the northern property boundary of no. 53 Old Steine, southwards for a distance of 3 metres	Z
2	Bartholomews	north	From a point adjacent to the eastern property boundary of no. 22 East Street, westwards for a distance of 6metres	Z
3	Bedford Place	East	From a point 10.5 metres south of the southern kerbline of Western Road southwards for 3 metres.	Z
4	Bedford Square	south	From a point 2metres east of the western boundary of Bedford Square, eastwards for a distance of 6metres	Z
5	Black Lion Street	east	From a point 6metres south of the southern property boundary of no. 17a Black Lion Street, southwards for a distance of 6metres	
6	Cavendish Place	west	From a point 10metres north of the northern kerb line of Kings Road, northwards for a distance of 3metres	Z
7	Church Street	north	From a point 13metres east of the property boundary of nos. 118/119 Church Street, eastwards for a distance of 6metres	
8	Church Street	south	From a point 12metres east of the eastern property boundary of no. 46 Windsor Street, eastwards for a distance of 11 metres	Z
9	Clarence Square	north	From a point 2metres east of the eastern property boundary of no. 28 Clarence Square, westwards for a distance of 15metres	Z
10	Clarence Square	north	From a point 2metres east of the eastern property boundary of no. 36 Clarence Square, westwards for a distance of 10metres	Z
11	Duke Street	north	From a point 2 metres west of the eastern property boundary of Trinity Church, westwards for a distance of 6metres	Z
12	East Street	west	From a point 1metre south of the northern property boundary of no. 7 East Street, southwards for a distance of 6metres	Z
13	Hampton Place	east	From a point 6 metres south of the southern kerbline of Upper North Street, southwards for a distance of 4 metres.	Z
14	King Place	north	From a point 17 metres east of the eastern kerbline of King Place (north -	
15	Little Preston	east	south section), eastwards for a distance of 3 metres From a point 1 metre south of the northern property boundary of no. 85	
16	Street Middle Street	west	Western Road, southwards for a distance of 13metres From a point 2metres north of the property boundary of nos. 2/3 Middle	
17	Montpelier Road	west	Street, southwards for a distance of 6metres From a point 1 metre north of the property boundary nos. 45/46 Montpelier	
18	Montpelier Street	east	Road, northwards for a distance of 6metres From a point 2metres south of the property boundary of nos. 30/31	Z
19	Norfolk Square	north	Montpelier Street, southwards for a distance of 6metres From a point 5metres east of the western property boundary of no. 29	Z
20	Norfolk Square	west	Norfolk Square, eastwards for a distance of 6metres From a point opposite the northern property boundary of no. 45 Norfolk	Z
21	Norfolk Square	west	Square, southwards for a distance of 6metres From a point 2metres south of the northern property boundary of no. 11	Z
22	Oriental Place	west	Norfolk Square, northwards for a distance of 6metres From a point 16metres south of the southern property boundary of no. 35	Z
23	Palace Place	north	Oriental Place, southwards for a distance of 6metres At the far northern end of the road, from the western kerbline, eastwards for	Z
24	Queen Square	north	a distance of 6 metres to the eastern kerbline From a point adjacent to the northern property boundary of no. 11 Queen	Z
25	Regent Hill	eats	Square, eastwards for a distance of 5metres From a point opposite 2metres south of the southern property boundary of	Z
26	Sillwood Road	east	no.16 Regent Hill, southwards for a distance of 3metres From a point 2metres north of the southern property boundary of no. 25	Z
20	Sillwood Road	east	Sillwood Road, northwards for a distance of 3metres From a point 6 metres north of the northern kerbline of Sillwood Street,	Z
28	Spring Gardens	west	northwards for a distance of 3 metres From a point 9metres north of the northern kerb line of Church Street,	Z
29	Spring Street	east	northwards for a distance of 6metres From a point adjacent to the southern property boundary of no. 156 Western	Z
30	Spring Street	west	Road, northwards for a distance of 3metres From a point adjacent to the southern property boundary of no. 155 Western	Z
31	Temple Street	east	Road, northwards for a distance of 3metres From a point 15 metres north of the northern kerbline of Western Road,	Z
32	Tichborne	west	northwards for a distance of 5 metres From a point opposite the southern boundary of no.19 Tichborne Street,	Z
32	Street	west	northwards for a distance of 6metres	2

Part 12.1

Loading Only At Any Time

	Only At Any Time Street Name	Side of	Description	CPZ	
	Street Name	Road	Description	GFZ	
1	Bartholomews	south	From a point opposite the property boundary of nos. 4/5 Bartholomews, westwards for a distance of 16metres	Z	
			From a point 37 metres south of the southern kerbline of Prince		
2	Black Lion Street	east	Albert Street, southwards for a distance of 6.6 metres	Z	
3	Cannon Place	east	From a point 14 metres south of the southern kerbline of Russell Road, southwards for a distance of 45 metres	Z	
4	Cannon Place	west	From a point 35 metres north of the junction with Kings Road,	Z	
4	Carmon r lace	WESI	northwards for a distance of 23 metres	2	
5	Castle Square	south	From a point 20 metres east of the eastern kerbline of East Street eastwards for a distance of 30 metres.	Z	
6	Church Street	south	From a point adjacent to eastern the property boundary of no. 1 Church Street, eastwards for a distance of 24metres	Z	
7	Church Street	south	From a point opposite 8metres west of the eastern property boundary of no. 1 Marlborough Place, westwards for a distance of 20metres	Z	
8	Dean Street	west	From the northern boundary of No 38 Dean Street southwards for a distance of 7 metres.	Z	
0	Duko Rood	001146	From a point 1 metre north of the southern property boundary of	Z	
9	Dyke Road	south	no. 11 Dyke Road, northwards for a distance of 9metres	Z	
10	East Street	west	From a point 2metres south of the property boundary of nos. 6/7 East Street, southwards for a distance of 12metres	Z	
11	East Street	west	om a point 2metres north of the northern property boundary of s. 16to19 Eat Street, southwards for a distance of 10metres		
12	Gardner Street	east	om a point 1metre north of the property boundary of nos. 56/57 ardner Street, northwards for a distance of 35metres		
13	Gardner Street	east	om a point 2metre north of the property boundary of nos. 38/39 ardner Street, northwards for a distance of 31metres		
14	King Place	north	From a point 6metres east of the eastern kerbline of Kings Place north-south section) eastwards for a distance of 11metres		
15	King Place	west	From a point 8metres north of the southern property boundary of nos. 139to142 North Street, northwards for a distance of 11metres		
16	King's Road	south	rom a point adjacent to the western property boundary of no.5 (ing's Road, eastwards for a distance of 15metres		
17	Middle Street	East	From a point 4 metres north of the southern property boundary of no. 15 to 17 Middle Street, northwards for a distance of 13 metres.	Z	
18	North Street	north	From a point 5 metres east of the eastern flank wall of 173 North Street eastwards for a distance of 16 metres.	Z	
19	North Street	South	From a point 67 metres east of the eastern kerbline of West Street eastwards for a distance of 22 metres.	Z	
20	North Street	South	From a point 101 metres east of the eastern kerbline of West	Z	
21	North Street	south	Street eastwards for a distance of 22 metres. From a point 18 metres east of the eastern kerbline of Ship Street	Z	
			eastwards for a distance of 16 metres. From a point 48 metres east of the eastern kerbline of Ship Street		
22	North Street	south	eastwards for a distance of 18 metres.	Z	
23	North Street	south	From a point 28 metres west of the western kerbline of East Street westwards for a distance of 24 metres.	Ζ	
24	Old Steine	South	From a point 17 metres east of the eastern kerbline of Pool Valley eastwards for a distance of 11 metres.	Z	
25	Oriental Place	west	From a point 2metres north of the property boundary of nos. 34/35 Oriental Place, northwards for a distance of 18metres	Z	

		northeas	From a point opposite the southern property boundary of no. 59	
26	Prince Albert Street	t	Ship Street, southwards for a distance of 15metres	Z
27	Queensbury Mews	east	From a point 10 metres north of the southern property boundary of no 9 Queensbury Mews, northwards for a distance of 8 metres	z
28	Regency Square	east	From a point adjacent to the property boundary of nos. 56/57 Regency Square, northwards for a distance of 12metres	Z
29	Regency Square	north	From a point adjacent to the property boundary of nos. 27/28 Regency Square, eastwards for a distance of 12metres	Z
30	Regency Square	west	From a point adjacent to the southern property boundary of no. 4 Regency Square, northwards to a point adjacent to the northern property boundary of no. 4 Regency Square	z
31	Regency Square	west	From a point 4metres south of the southern property boundary of no. 14 Regency Square, northwards for a distance of 12metres	z
32	Ship Street	east	From a point opposite the Property boundary of nos. 29/30 Ship Street, northwards for a distance of 18metres	Z
33	Ship Street	west	From a point 10metres north of the northern property boundary of no. 2 Ship Street, northwards for a distance of 19metres	
34	Western Road	north	From a point 43.5 metres east of the eastern kerbline of its junction with Hampton Place, eastwards for a distance of 14 metres.	Z
35	Western Road	north	From the western kerbline of its junction with Crown Street, westwards for a distance of 23 metres.	Z
36	Western Road	north	From the eastern kerbline of its junction with Crown Street, eastwards for a distance of 20.5 metres.	Z
37	Western Road	north	From a point 45.5 metres west of the western kerbline of its junction with Regent Hill, westwards for a distance of 21 metres.	Z
38	Western Road	south	From a point 18 metres south-west of the southern kerbline of North Street south-westwards for a distance of 11 metres.	Z

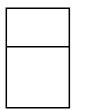
Part 12.2 Loading Only 24 hours of any day (for up to a period of 30 minutes, no return within 1 hour) residential roads

litem NO	Street Name	Side of Road	Description	
Not Used				

Part 12.3

Loading Only 9am to 6pm of any day (for up to a period of 30 minutes, no return within 1 hour) commercial roads

Item No	Street Name	Side of Road	Description
Not Used			



Part 12.4 Loading Only 9am to 8pm Monday to Sunday (for up to a period of 1 hour, no return within 30 mintues)

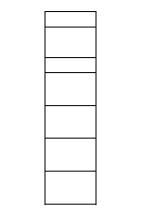
litem No	Street Name	Side of Road	Description	
Not Used				

Part 12.5 Loading Only Monday - Saturday 8am to 6pm (up to a period of 30 minutes, no return within 1 hour)

Item No	Street Name	Side of Road	Description	
Not Used				

Part 12.6 Loading Only Monday - Saturday 9am to 6pm

Item No	Street Name	Side of Road	Description
Not used			



Part 12.7 Loading Only Monday - Saturday 9am to 6pm (for up to a period of 30 mintues, no return within 1 hour)

Item No	Street Name	Side of Road	Description	
1	Bond Street	east	from a point 13.2 metres south of the southern kerbline of Church Street southwards for a distance of 8 metres	Z
2	Bond Street	east	from a point 7.9 metres north of the prolongation of the northern kerbline of Bond Street Laine northwards for a distance of 12.9 metres	Z

Part 12.8 Loading Only Monday - Saturday 9am to 6pm (for a period of up to 1 hour no return within 1 hour)

Item No	Street Name	Side of Road	Description	
Not Used				

Part 12.9 Loading Only Monday to Saturday 8.00am to 6.00pm (inclusive) Maximum Loadin of one hour no return within 1hour

Item No	Street Name	Side of Road	Description
Not			
Used			

g Period

Part 12.10 Loading Only 12am to 10am and 4pm and 12am Maximum Loading Period of one hour no return within 1hour

Item No	Street Name	Side of Road	Description	CPZ
1	Jubilee Street	VVAST	From a point 75 metres north of the northern kerbline of Church Street and for a length of 20 metres.	Z

Part 13.1

Taxi Rank At Any Time

Item No	Street Name	Side of Road	Description	CPZ	
1	East Street	opot	From a point 4metres south of the southern kerbline of Castle Square,	Z	
1	East Street	east	southwards for a distance 34metres	2	
2	East Street	centre	From a point 4metres south of the southern kerbline of Castle Square,	z	
2		Centre	southwards for a distance 15metres	2	
3	East Street west	west	From a point 7metres south of the southern kerbline of Castle Square,	z	
5		west	southwards for a distance 33metres	2	
4	Norfolk Road	east	From a point 3metres north of the southern property boundary of no.	z	
4	NUTUK NUAU	easi	52 Norfolk Road, northwards for a distance of 14metres	2	
5	Pool Valley	West	From a point 10.3 metres north of the northern kerbline of Grand	z	
5	FOOI Valley	WESI	Junction Road, northwards for a distance of 10.7 metres.	2	
6	6 Pool Valley	west	From a point 6 metres south of the southern kerbline of Old Steine,	z	
0		west	southwards for a distance of 14 metres	4	
7	Preston Street north	north	From a point 1metre north of the southern property boundary of no. 3	z	
i	r lesion Stieet	on Street north	Preston Street, northwards for a distance of 16metres	2	
8	Queen Square	centre	From a point adjacent to the property boundary of nos. 9/10 Queen	z	
0	Queen Oquare	Centre	Square, southwards for a distance of 33metres	2	
9	Queen Square	east	From a point 15 metres north of the northern kerbline of North Street,	7	
9	Queen Square	easi	northwards for a distance of 18 metres	2	
			From a point adjacent to the property boundary of nos. 77/78 West		
10	West Street	east	Street, southwards to a point adjacent to the southern property	Z	
			boundary of no. 81 West Street		
11	11 West Street	west	From a point oppoiste the property boundary of nos. 78/79 West	7	
11	11 West Street		Street, southwards for a distance of 25metres	2	
12	Western Street	east	From a point 11metres south of the southern property boundary of	z	
14		Casi	no.37 Western Street, southwards for a distance of 16metres	4	

Part 13.2 Taxi Rank & Loading Bay

Item No	Street Name	Side of Road Description		CPZ
1	Castle Square	South Side	From a point 21 metres east of the eastern kerbl;ine of East Street eastwards for a distance of 30 metres.	z
2	Western Road		From a point 13.5 metres east of the eastern kerbline of its junction with Spring Street, eastwards for a distance of 15 metres.	Z

Part 14.1 <u>Ambulance Parking Bays At Any Time</u>

Item No	Street Name	Side of Road	Description	CPZ
1	Bedford Place	West	From a point 9 metres south of the southern kerbline of Western Road southwards for a distance of 14 metres.	Z

Part 15.1 Police Parking Bays At Any Time

Item No	Street Name	Side of Road	Description	CPZ
1	Queen Square		From a point 12 metres north of the junction with North Street, northwards for a distance of 5.5 metres	Z

Part 16.1

Public Ser	vice Vehicles At A	Any Time		
Item No	Street Name	Side of Road	Description	CPZ
1	Montpelier Road	East	From a point 22 metres north of the northern kerbline of Sillwood Street, northwards for a distance of 12 metres	Z
2	Pool Valley	East	Froma point 10.2 metres north of the northern kerbline of Grand Junction Road, northwards to a point 29.6 metres south of the southern kerbline of Old Steine.	Z

Part 17.1 Bus Stand Waiting Limited to 20 minutes no return within 1 hour

litem No	Street Name	Side of Road	Description	
Not Used				

tem No (1)	Street Name (2)	Specific Properties (3)	Comments (4)	CPZ (
1	Air Street	Excluding Nos.1a - 6 inclusive	Nos.1a - 6 inclusive (Car Free)	Z
2	Alfred Davey Court			Z
3	Bartholomew Square			Z
4	Bartholomew's			Z
5	Bedford Place			Z
6	Bedford Square			Z
7	Bedford Towers			Z
8	Belbourne Court			Z
9	Belvedere Terrace			Z
10	Bishops Walk			Z
11	Black Lion Lane			Z
12	Black Lion Street			Z
13	Bond Street			Z
14	Bond Street Cottages			Z
15	Bond Street Laine			Z
16	Bond Street Row			Z
17	Borough Street			Z
18	Boundary Passage			Z
19	Boyce's Street	Excluding No. 14		Z
20	Bread Street			Z
21	Brighton Place			Z
22	Brighton Square			Z
23	Brills Lane			Z
24	Burleigh Court			Z
25	Cannon Place			Z
26	Castle Square			Z
27	Castle Street	Excluding development of 2 residential units at the ex Brighton Corporation Depot access between No.s 35 & 36	development of 2 residential units at the ex Brighton Corporation Depot access between No.s 35 & 36 (Car Free)	Z
28	Cavendish Place			Z
29	Chartwell Court			Z
30	Church Street	No.s 1-36 and 68-120 only		Z
31	Clarence Gardens			Z
32	Clarence Square	Excluding No. 29	No. 29 (Car Free)	Z
33	Clifton Place			Z
34	Clifton Terrace	Nos 34-35 inclusive only		Z
35	Cranbourne Street			Z
36	Crown Street			Z
37	Dean Street			Z
38 39	Duke Street			Z
<u> </u>	Duke's Court Dukes Lane	+		Z
40 41	Dukes Lane Dyke Road	No.s 1-41 only		
41	Dyke's Passage			Z
42	East Street	1		Z
43	Farm Yard	1		Z
45	Fred Emery Court	1		Z
46	Gardner Street	Excluding No.9	No.9 (Car Free)	Z
47	Golden Lane			
48	Grand Parade	1	1	Z
49	Grenville Street			Z
50	Hampton Place			Z
51	Hampton Street			Z
52	Hampton Terrace			Z
53	Heather Court			Z
54	Imperial Arcade			Z
55	Jew Street			Z
56	Jubilee Street	Excluding No. 14	No. 14 (Car Free)	Z
57	King Place			Z
58	King Street			Z
59	Kings Court			Z
60	Kings Road			Z
61	Kingsley Court			Z
62	Lewis's Buildings			Z
63	Little East Street			Z
64	Little Preston Street			Z

Part 18.1 Street eligible for a Resident's Permit

Part 18.1 Street eligible for a Resident's Permit

	Street Name (2)	Specific Properties (3)	Comments (4)	CPZ (5)
65	Market Street			Z
66	Marlborough Mews			Z
67	Marlborough Place	Nos. 1 to 25 inclusive only		Z
68	Marlborough Street			Z
69	Meeting House Lane			Z
70	Metropole Court			Z
71	Middle Street	Excluding Nos 20 - 23	Nos 20 - 23 (Car Free)	Z
72	Montpelier Place			Z
73	Montpelier Road			Z
74	Montpelier Street			Z
75	Montpelier Terrace			Z
76	Montpelier Villas			Z
77	New Road			Z
78	Nile Pavilions			Z
79	Nile Street			Z
80	Norfolk Buildings			Z
81	Norfolk Mews			Z
82	Norfolk Road			Z
83	Norfolk Square			Z
<u>84</u> 85	Norfolk Street Norfolk Terrace			Z
85 86	Norfolk Terrace			Z Z
86 87	North Street Quadrant	Evoluting Nos 2 12 inclusive	Nos 3-13 inclusivo (Cor Erco)	Z Z
87	North Street Quadrant	Excluding Nos.3-13 inclusive	Nos.3-13 inclusive (Car Free)	Ζ.
88	Old Steine	Specific properties on South Side - Excluding east-side properties 2-13 inclusive and Royal York Buildings	Royal York Buildings (car free)	z
89	Orange Row			Z
90	Oriental Place			Z
91	Palace Place			Z
92	Park Royal			Z
93	Pavilion Buildings			Z
94	Pavilion Parade			Z
95	Pimms Gardens			Z
96	Pool Pass			Z
97	Pool Valley			Z
98	Portland Street			Z
99	Preston Street			Z
100	Prince Albert Street			Z
<u>101</u> 102	Prince's Place Princes Street			Z
103	Queens Road	No.s 1-31 and 112-133 only		Z
104	Queensbury Mews			Z
105	Raglan Court			Z
106	Regency Mews			Z
107	Regency Road			Z
108	Regency Road			Z
109	Regency Square			Z
110	Regent Arcade			Z
111	Regent Hill			Z
112	Regent Row			Z
113	Regent Street	Excluding Nos. 30, 31 & 32	Nos. 30, 31 & 32 (Car Free)	Z
114	Russell Mews			Z
115	Russell Place			Z
116	Russell Road			Z
	Russell Square			Z
117			Nos.70 & 71 (Car Free)	Z
117 118	Ship Street	Excluding Nos.70 & 71		
117 118 119	Ship Street Ship Street Court			Z
117 118 119 120	Ship Street Ship Street Court Ship Street Gardens			Z
117 118 119 120 121	Ship Street Ship Street Court Ship Street Gardens Sillwood Court			Z Z
117 118 119 120 121 122	Ship Street Ship Street Court Ship Street Gardens Sillwood Court Sillwood Place			Z Z Z
117 118 119 120 121 122 123	Ship Street Ship Street Court Ship Street Gardens Sillwood Court Sillwood Place Sillwood Road			Z Z Z Z
117 118 119 120 121 122 123 124	Ship Street Ship Street Court Ship Street Gardens Sillwood Court Sillwood Place Sillwood Road Sillwood Street			Z Z Z Z Z
117 118 119 120 121 122 123	Ship Street Ship Street Court Ship Street Gardens Sillwood Court Sillwood Place Sillwood Road			Z Z Z Z

Part 18.1 Street eligible for a Resident's Permit

Item No (1)	Street Name (2)	Specific Properties (3)	Comments (4)	CPZ (5)
128	Spring Street			Z
129	St. Margaret's Place			Z
130	Steine Lane			Z
131	Stone Street			Z
132	Sussex Heights			Z
133	Temple Street			Z
134	Tichbourne Street	Excluding No.18	No.18 (Car Free)	Z
135	Union Street			Z
136	Upper North Street	Excluding Nos.45 and 105	Nos.45 and 105 (Car Free)	Z
137	Victoria Place			Z
138	Victoria Street			Z
139	West Street	Excluding development of 64 residential units at Nos 65 - 75	development of 64 residential units at Nos 65 - 75 (Car Free)	Z
140	Western Road	No.s 1 - 211 (between North Street and Little Western Street) only		Z
141	Western Street			Z
142	Western Terrace			Z
143	Windsor Court			Z
144	Windsor Street			Z
145	Wykeham Terrace			Z